

<u>INDEX</u>

SHEET NO.

3 - 4

7-10

DESCRIPTION

PROFILES

TITLE SHEET & INDEX

PARCEL SUMMARY SHEET

TYPICAL SECTIONS

LOCATION PLAN

PROPERTY PLANS

MASSACHUSETTS DEPARTMENT OF TRANSPORTATION HIGHWAY DIVISION

HOLYOKE LOWER WESTFIELD RD AT HOMESTEAD AVE

STATE FED. AID PROJ. NO. SHEET NO. PROJECT FILE NO. 606045

PRELIMINARY RIGHT OF WAY PLANS TITLE SHEET & INDEX

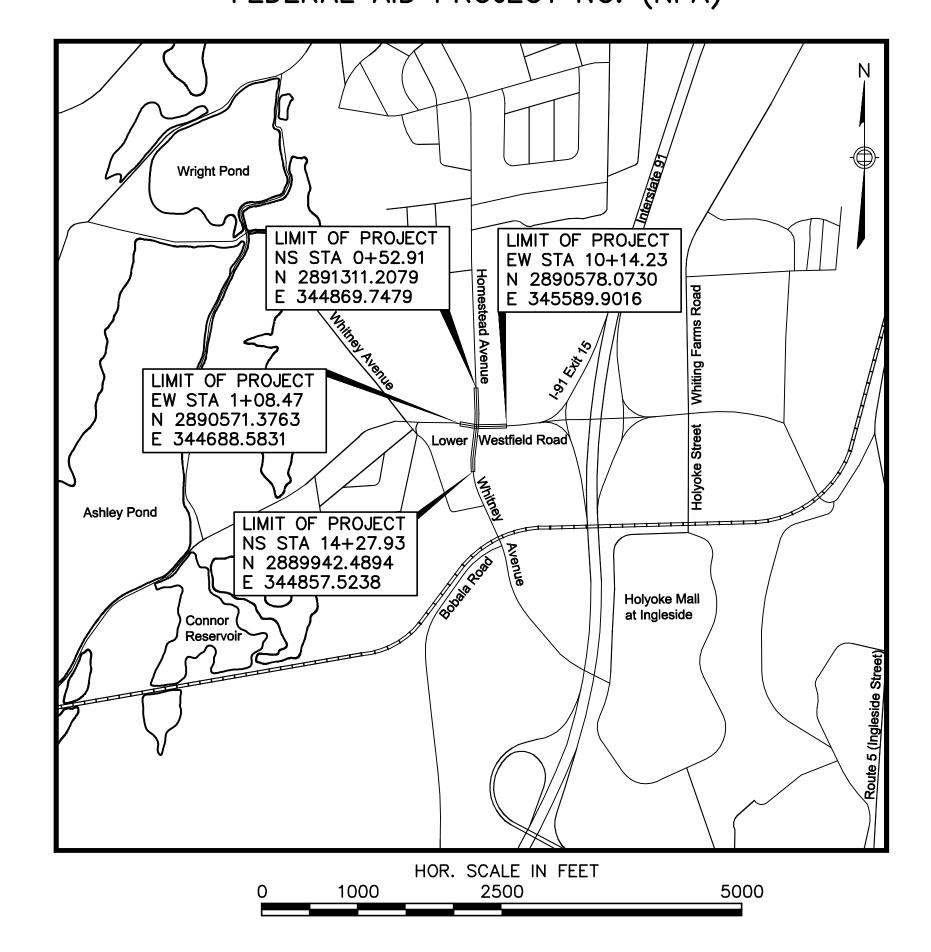
TRANSPORTATION IMPROVEMENT PROJECT LOWER WESTFIELD ROAD AT HOMESTEAD AVENUE

IN THE CITY OF

HOLYOKE

HAMPDEN COUNTY

FEDERAL AID PROJECT NO. (NFA)



THE 1988 MASSACHUSETTS HIGHWAY DEPARTMENT STANDARD SPECIFICATIONS FOR HIGHWAYS AND BRIDGES (ENGLISH EDITION), THE SUPPLEMENTAL SPECIFICATIONS (ENGLISH EDITION), DATED JUNE 15, 2012; THE STANDARD SPECIAL PROVISIONS (LATEST EDITION); THE 2010 MASSDOT CONSTRUCTION STANDARD DETAILS; THE 2009 "MANUAL ON 2006 STANDARD DRAWINGS AND DETAILS FOR THE DEVELOPMENT OF TRAFFIC MANAGEMENT PLANS; THE 1968 STANDARD DRAWINGS FOR TRAFFIC SIGNAL AND HIGHWAY LIGHTING; AND THE AMERICAN STANDARD FOR NURSERY STOCK (ANSI Z-60.1-2004): AND ALL AMENDMENTS WILL

DESIGN DESIGNATION

FUNCTIONAL CLASSIFICATION URBAN MINOR ARTERIAL DESIGN SPEED =35 mph* =18,600 vpd ADT - 2028 =22,863 vpd=0.096 =53% =2% T (PEAK HOUR) =4% T (AVERAGE DAY) =2,172 vph=1151 vph

> *15 mph FOR WEST LEG OF INTERSECTION (LOWER WESTFIELD ROAD)

	LIST OF DRAWING REVISIONS	
5/2/13	Per 4/30/13 ROW Community Compliance Comments	13
4/18/13	Revised per 4/18/13 State ROW Email Comments	12
4/15/13	Revised per 3/6/13 Comments and Utility Coordination	11
3/1/13	Revised per 75% Submission	10
1/11/13	Responses to ROW and Municipal ROW Comments	9
11/27/12	Revised per 75% Submission	8
8/29/12	Revised to per massDOT - ROW Bureau	7
8/28/12	Responses to Right-Of-Way DPH Comments	6
8/24/12	Responses to Right-Of-Way DPH Comments	5
8/14/12	Responses to Right-Of-Way DPH Comments	4
7/3/12	Per comments dated by MassDOT dated 6/29/2012	3
6/19/12	Per comments dated by MassDOT dated 3/6/2012	2
1/25/12	Per comments dated by MassDOT dated 9/23/2011	1
DATE	DESCRIPTION	REV#

TRANSPORTATION

AECOM

AECOM TECHNICAL SERVICES, Inc. 250 Apollo Drive Chelmsford, Massachusetts 01824 T 978.905.2100 F 978.905.2101

www.aecom.com



RECOMMENDED FOR APPROVAL

DEPARTMENT OF TRANSPORTATION FEDERAL HIGHWAY ADMINISTRATION APPROVED

APPROVED

Date

DIVISION ADMINISTRATOR

DIVISION ADMINISTRATOR Date

CHIEF ENGINEER

FENCE LINE. BASE or SURVEY LINE RIGHT OF WAY LINE .

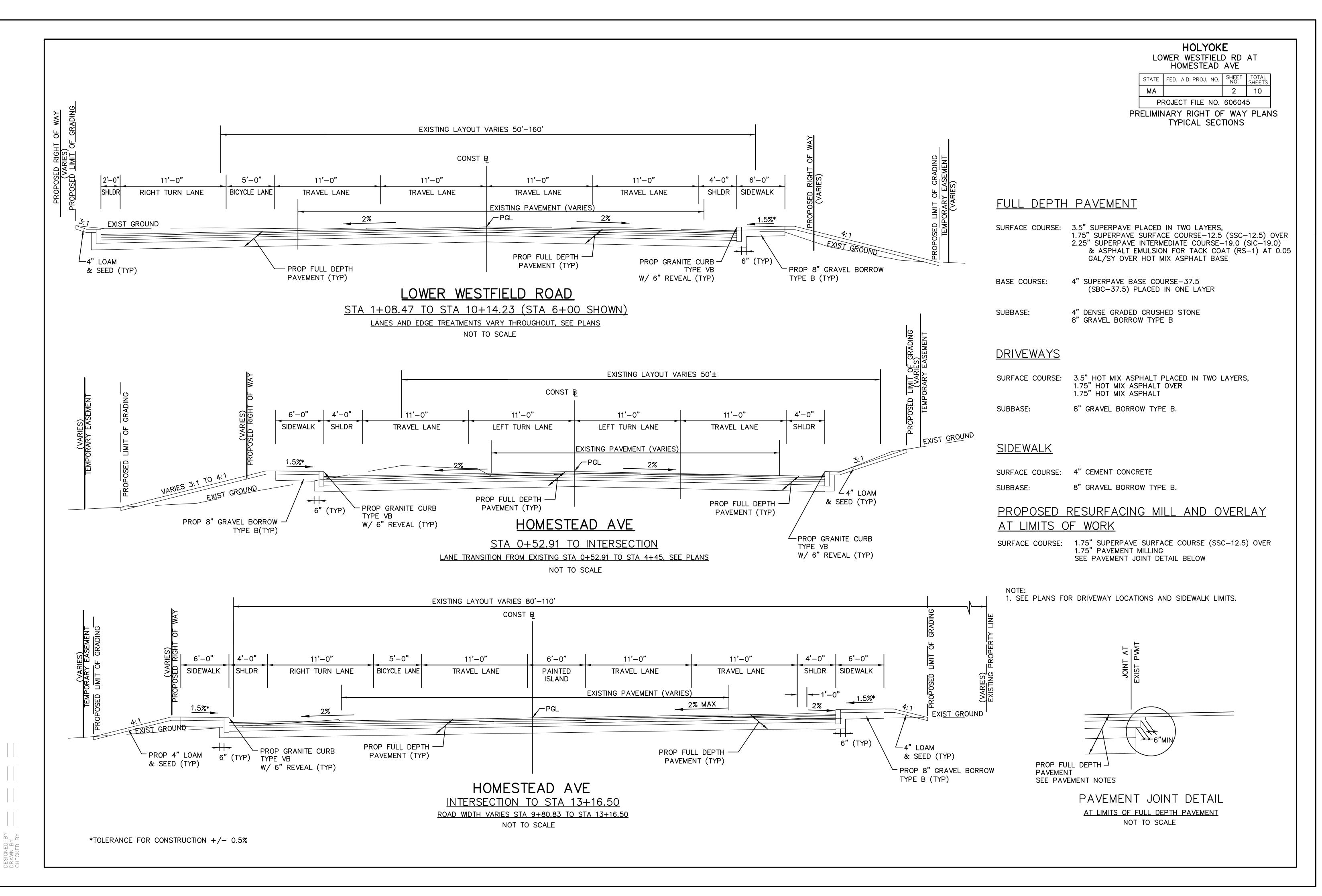
COUNTY, CITY or TOWN BOUNDARY LINE . . . -

COUNTY, CITY or TOWN SIDE LINE

ELEVATIONS UTILITY POLE.

LENGTH OF PROJECT (COMBINED ROADS) = 2,277.43 FEET = 0.431 MILES SCALE - AS NOTED

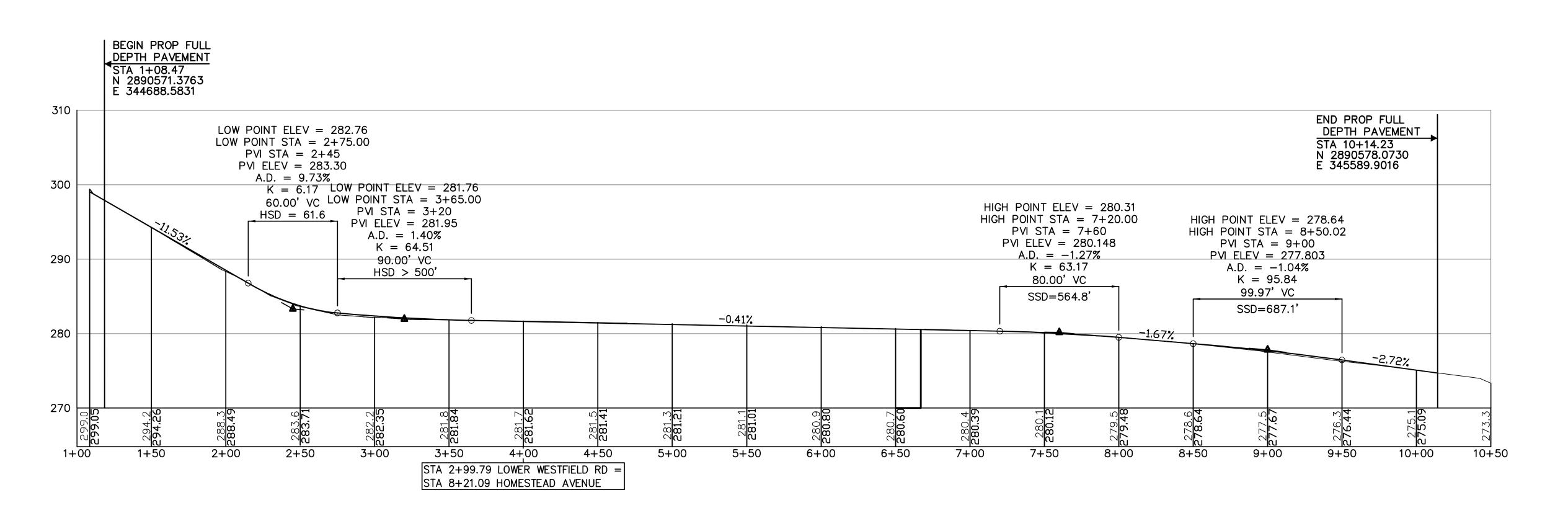
CONVENTIONAL SIGNS



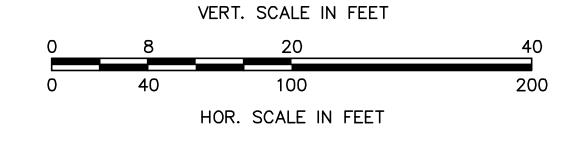
HOLYOKE LOWER WESTFIELD RD AT HOMESTEAD AVE

STATE	FED. AID PROJ. NO.	SHEET NO.	TOT/ SHEE
MA		3	10
PF	ROJECT FILE NO.	60604	5

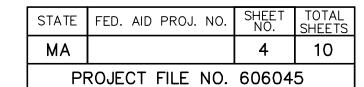
PRELIMINARY RIGHT OF WAY PLANS
PROFILE



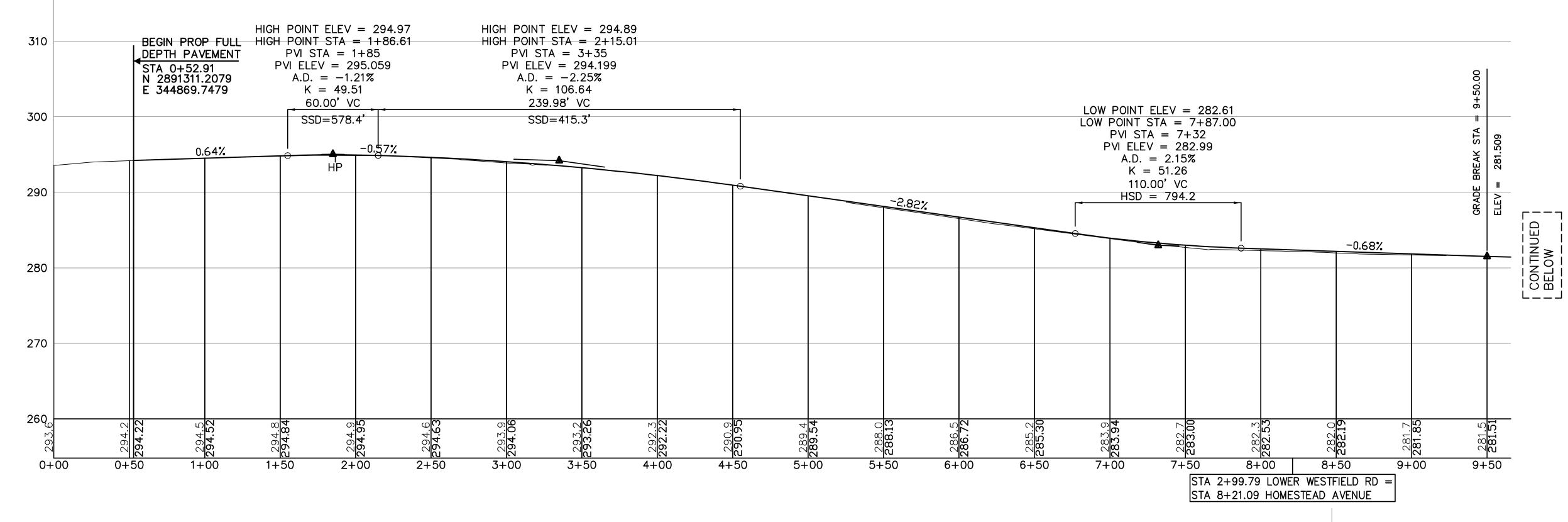
LOWER WESTFIELD ROAD

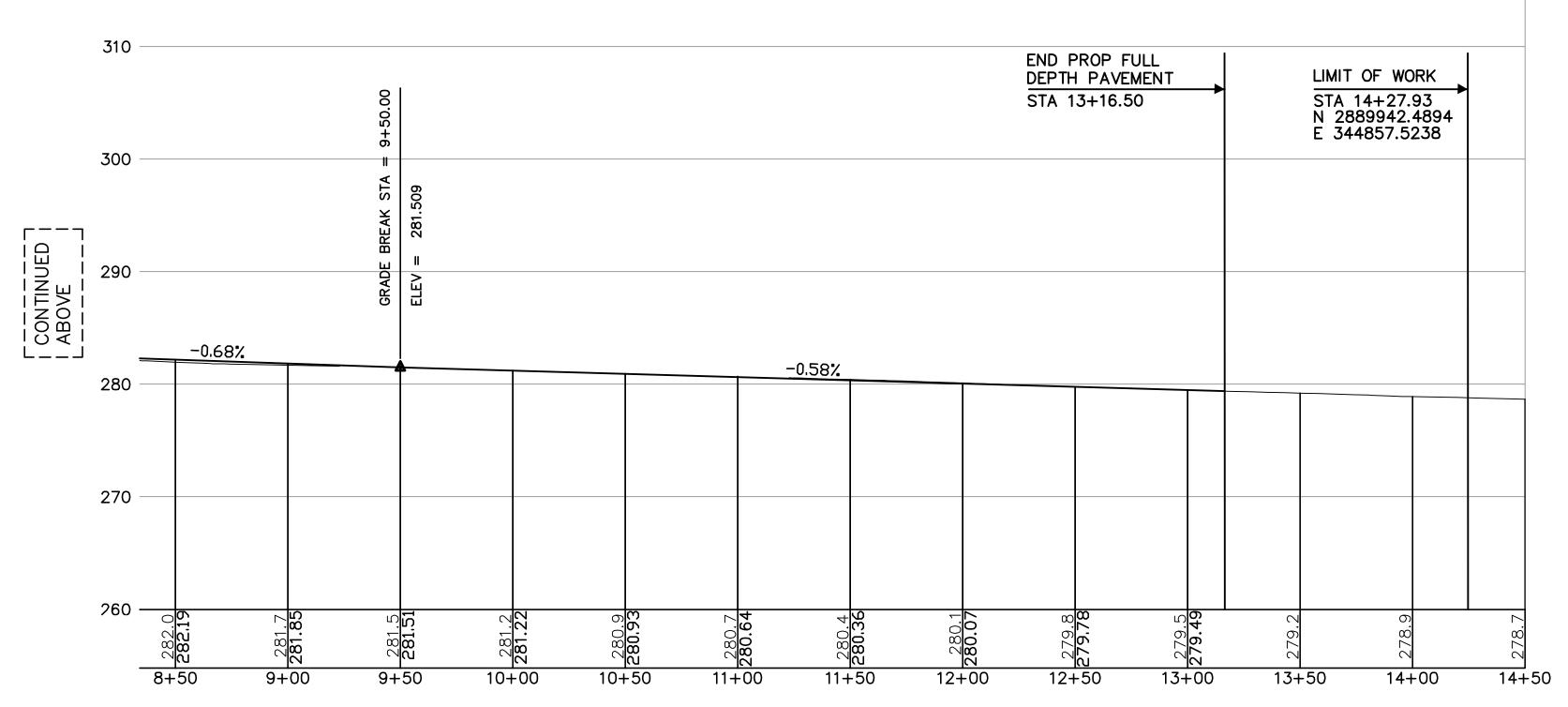


HOLYOKE LOWER WESTFIELD RD AT HOMESTEAD AVE

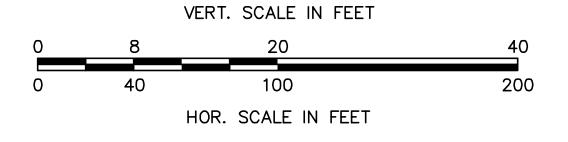


PRELIMINARY RIGHT OF WAY PLANS
PROFILE





HOMESTEAD AVE



HOLYOKE LOWER WESTFIELD RD AT HOMESTEAD AVE

STATE FED. AID PROJ. NO. SHEET TOTAL SHEETS

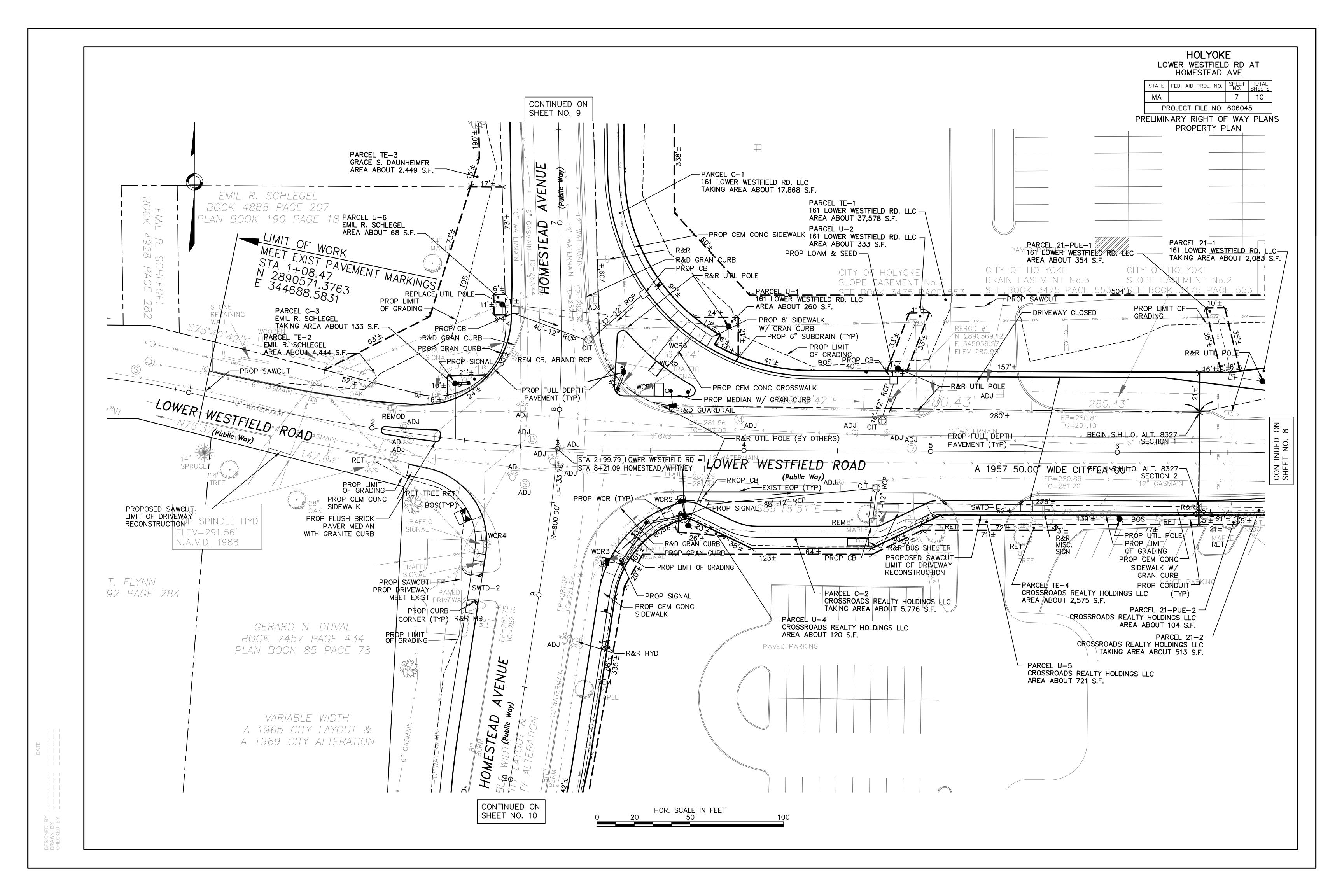
MA 5 10

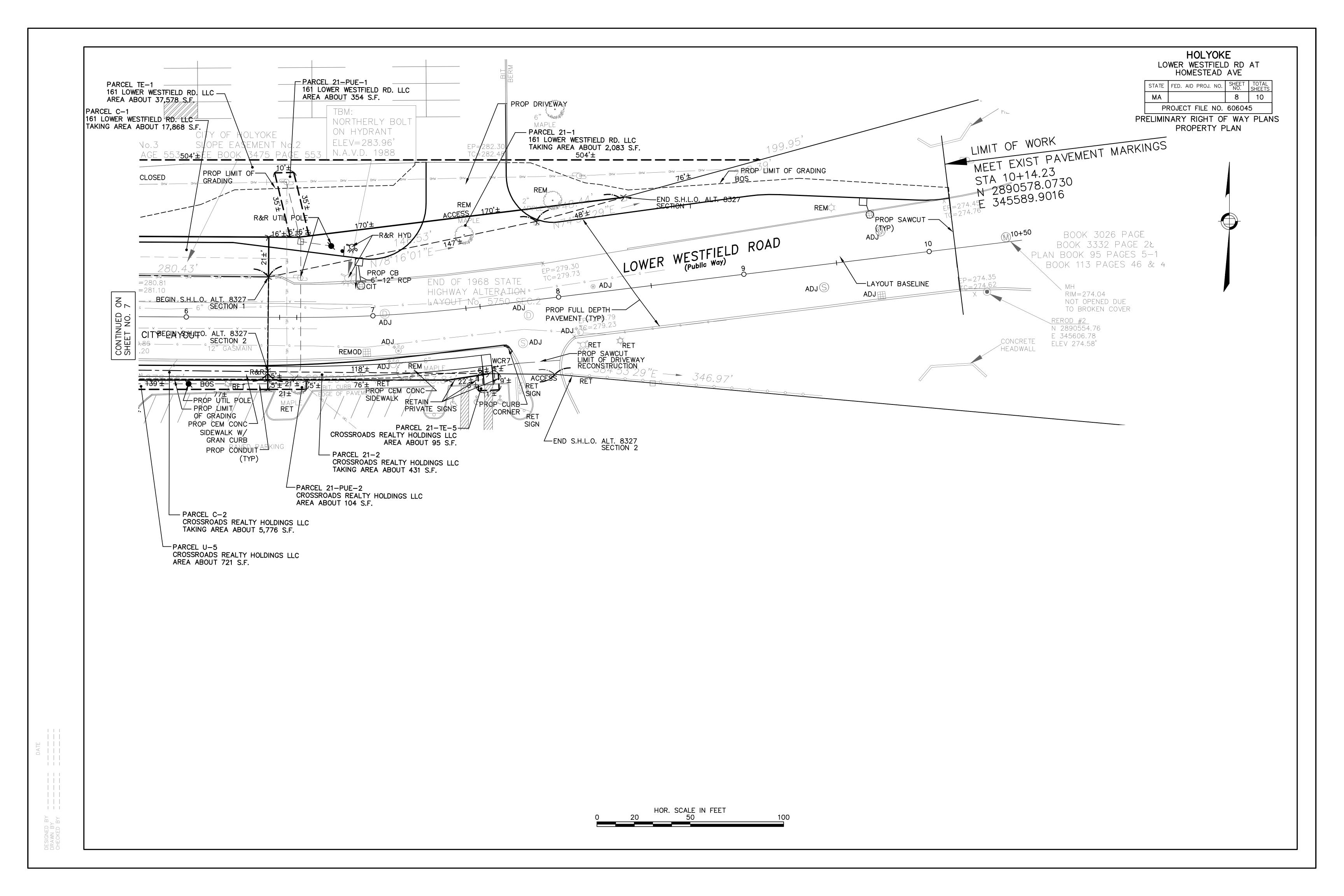
PROJECT FILE NO. 606045

PRELIMINARY RIGHT OF WAY PLANS
PARCEL SUMMARY SHEET

PARCEL NO.	PLAN SHEET	TITLEHOLDER		TITLE REFERENCE			AREA (S.F.+/-)						TOTAL	
			DEED	DEED PAGE		CERT	TAKEN		EASEMENT		TOTAL	TOTAL	PROPERTY	REMARKS
	NO.		воок	NO.	LCC NO.	NO.	STATE	CITY	TYPE	AREA	TAKEN	REMAINING	AREA (S.F.)	- 1
21-1	7,8	161 LOWER WESTFIELD ROAD, LLC	16390	478			2,083				19,951	1,276,846	1,296,797	
C-1	7,8,9	161 LOWER WESTFIELD ROAD, LLC	16390	478				17,868						ROADWAY WIDENING, SIDEWALK
TE-1	7,8,9	161 LOWER WESTFIELD ROAD, LLC	16390	478					TEMP.	37,578				GRADING, TURF ESTABLISHMENT, SLOPE WORK
U-1	7	161 LOWER WESTFIELD ROAD, LLC	16390	478					PERM.	260				PERMANENT UTILITY RELOCATION, POLE AND GUYS
U-2	7	161 LOWER WESTFIELD ROAD, LLC	16390	478					PERM.	333				PERMANENT UTILITY RELOCATION, POLE AND CONDUIT
21-PUE-1	7,8	161 LOWER WESTFIELD ROAD, LLC	16390	478					PERM.	354				PERMANENT UTILITY RELOCATION, POLE AND CONDUIT
21-2	7,8	CROSSROADS REALTY HOLDINGS, LLC	14014	49			431				6,289	396,864	403,153	
C-2	7,8,10	CROSSROADS REALTY HOLDINGS, LLC	14014	49				5,776						ROADWAY WIDENING, SIDEWALK, BUS PULLOUT, WHEELCHAIR RAMP ACCESS
TE-4	7,10	CROSSROADS REALTY HOLDINGS, LLC	14014	49					TEMP.	2,575				GRADING, REMOVE AND RESET HOLYOKE PEDIATRIC ASSOCIATES SIGN
21-TE-5	8	CROSSROADS REALTY HOLDINGS, LLC	14014	49					TEMP.	95				WHEELCHAIR RAMP CONSTRUCTION
U-4	7	CROSSROADS REALTY HOLDINGS, LLC	14014	49					PERM.	120				PERMANENT UTILITY RELOCATION, POLE AND CONDUIT
U-5	7,8	CROSSROADS REALTY HOLDINGS, LLC	14014	49					PERM.	721				PERMANENT UTILITY RELOCATION, POLE AND CONDUIT
21-PUE-2	7,8	CROSSROADS REALTY HOLDINGS, LLC	14014	49					PERM.	104				PERMANENT UTILITY RELOCATION, CONDUIT
C-3	7	EMIL R. SCHLEGEL	190	18				133			133	16,952	17,085	TRAFFIC SIGNAL MAST ARM
TE-2	7	EMIL R. SCHLEGEL	190	18					TEMP.	4,444				GRADING, TURF ESTABLISHMENT, SLOPE WORK
U-6	7	EMIL R. SCHLEGEL	190	18					PERM.	68				PERMANENT UTILITY RELOCATION, POLE
TE-3	7,9	GRACE S. DAUNHEIMER	17184	70					TEMP.	2,449				GRADING, TURF ESTABLISHMENT, SLOPE WORK
					1									
					1									
						1	1	1		ļ		1	<u>I</u>	

HOLYOKE LOWER WESTFIELD RD AT HOMESTEAD AVE STATE FED. AID PROJ. NO. SHEET TOTAL SHEETS PROJECT FILE NO. 606045 PRELIMINARY RIGHT OF WAY PLANS LOCATION PLAN END S.H.L.O. ALT 8327 — LAYOUT BASELINE-SECTION 1 END S.H.L.O. ALT 8327
SECTION 2 PARCEL 21-1-AREA ABOUT 2,083 S.F. PARCEL 21-PUE-1-AREA ABOUT 354 S.F. BEGIN S.H.L.O. ALT 8327 — SECTION 1 PARCEL 21-2 — AREA ABOUT 513 S.F. -PARCEL 21-PUE-2 AREA ABOUT 104 S.F. -BEGIN S.H.L.O. ALT 8327 SECTION 2 PARCEL U-2 PARCEL U-5 | | | | AREA | ABOUT | 333 | | S.F. | — AREA ABOUT 721 S.F. PARCEL C-2 161 LOWER WESTFIELD ROAD LLC AREA ABOUT 1,296,797 SF N/F 161 LOWER WESTFIELD ROAD LLC BOOK 16390 PAGE 478 — AREA ABOUT 5,776 S.F. PARCEL U-1-CROSSROADS REALTY HOLDINGS, LLC
BOX 14014 PAGE 49
CROSSROADS REALTY HOLDINGS, LLC
AREA ABOUT 403,153 S.F. AREA ABOUT 260 S.F. PARCEL C-1— AREA ABOUT 17,868 S.F. PARCEL U-4 - AREA ABOUT 120 S.F. N/F SEALED AIR CORPORATION BOOK 5075 PAGE 25 HOMESTEAD AVENUE LIMITOR OF AGE WORK PARCEL U-6-STA 0+52.91 N 2891311.2079 E 344869.7479 AREA ABOUT 68 S.F. EMIL R. SCHLEGEL AREA ABOUT 17,085 SF PARCEL C-3—
AREA ABOUT 133 S.F. MARY LOÙ KANIECKI BOOK 13095 PAGE 368 N/F GARY T. FLYNN BOOK 11892 PAGE 284 <u>APPROX.</u> P<u>L</u> PROP BASELINE — APPROX. PL 1 1 1 HOR. SCALE IN FEET 250 NOTE: PLAN INCLUDES TAKINGS IN MUNCIPAL AREAS ALONG LOWER DESIGNED DRAWN BY CHECKED I WESTFIELD ROAD FOR INFORMATIONAL PURPOSES ONLY.





HOLYOKE LOWER WESTFIELD RD AT HOMESTEAD AVE STATE FED. AID PROJ. NO. SHEET TOTAL SHEETS PROJECT FILE NO. 606045 PRELIMINARY RIGHT OF WAY PLANS PROPERTY PLAN PARCEL TE-3 GRACE S. DAUNHEIMER AREA ABOUT 2,449 S.F.— - PROP SAWCUT LIMIT OF DRIVEWAY PARCEL TE-2
EMIL R. SCHLEGEL
AREA ABOUT 4,444 S.F. PROP SAWCUT RECONSTRUCTION RECONSTRUCTION 246'± PUBLIC ADJ(3) REMOD 1961 20.00' WIDE CITY LAYOUT CONTINUED ON SHEET NO. 7 PROP FULL DEPTH --- e --- e X REMOD AD AVENUE HOMESTEAD AVENUE (Public Way) PAVEMENT (TYP) -8'-12" RCP REM HEDGES PROP CB 315°± REM UTIL POLE PROP CB REM UTIL POLE ←PROP 6" SUBDRAIN 338'± 338'± PARCEL TE-1 161 LOWER WESTFIELD RD. LLC-AREA ABOUT 37,578 S.F. PARCEL C-1
161 LOWER WESTFIELD RD. LLC
TAKING AREA ABOUT 17,868 S.F. LIMIT OF WORK MEET EXIST PAVEMENT MARKINGS STA 0+52.91 N 2891311.2079 E 344869.7479 PROP SAWCUT RECONSTRUCTION PROP6SAWCUT— EP=292.63 CONTINUED ABOVE EB=29 46280 □ADJ -8'-12" RCP 76 ± TAMPROP CEM CONC SIDEWALK -REM UTIL POLE —PROP LIMIT OF GRADING PARCEL_G-PARCEL TE-1
161 LOWER WESTFIELD RD. LLC
AREA ABOUT 37,578 S.F. 161 LOWER WESTFIELD RD. LLC HOR. SCALE IN FEET

HOLYOKE LOWER WESTFIELD RD AT HOMESTEAD AVE STATE FED. AID PROJ. NO. SHEET TOTAL SHEETS 10 | 10 PROJECT FILE NO. 606045 PRELIMINARY RIGHT OF WAY PLANS PROPERTY PLAN LIMIT OF WORK

MEET EXIST PAVEMENT MARKINGS 2

MEET 14+27.9394

STA 188942.73894

N 288957.5238

E 344857.5238 40 \rightarrow 0, 4, 20, 20, 4, 50, 4, LIMITED FULL DEPTH PER SPRUMENTALL -STA-137-16.50 PROP SAWCUT

LIMIT OF DRIVEWAY

RECONSTRUCTION

PROP CURB

CORNER (TYP) R&R UTIL POLE, PROP GUY
PROP SAWCUT
LIMIT OF DRIVEWAY
RECONSTRUCTION ONED REM TREE REM TREE PROP LIMIT
OF GRADING
R&R SIGN WCR-8 R&R MB R&R, MB R&R MB 40.082=31 HOMESTEAD AVENUE PROP SAWCUT— (Public Way) , CIT ADJ ^L4'-12" RCP HOMESTEAD AVENU LO VARIABLED WIDT (Public Way) PROP FULL DEPTHA 1965 CTTP LAYOUT & TO WILL Way)

CIT PAVEMENT (TYP)

7'-12" RCP

ALTERATION EP=279.87 TC=280.24 EP=279.25 PAVED - PROP CEM CONC SIDEWALK ∠ PARCEL TE-4
CROSSROADS REALTY HOLDINGS LLC
AREA ABOUT 2,575 S.F. PROP LIMIT OF GRADING PARCEL C-2
CROSSROADS REALTY HOLDINGS LLC
TAKING AREA ABOUT 5,776 S.F. HOR. SCALE IN FEET 50